

Red Mountain Exploration – New Massive Sulphide Discovery

ASX Code: WRM

Issued Securities Shares: 1,636 million Options: 570 million

Cash on hand (30 June 2018) \$1.98M

Market Cap (31 July 2018) \$16.3M at \$0.01 per share

Directors & Management Brian Phillips Non-Executive Chairman

Matthew Gill Managing Director & Chief Executive Officer

Peter Lester Non-Executive Director

lan Smith Non-Executive Director

Jeremy Gray Non-Executive Director

Shane Turner Company Secretary

Rohan Worland Exploration Manager

For further information, contact: Matthew Gill or Shane Turner Phone: 03 5331 4644

info@whiterockminerals.com.au www.whiterockminerals.com.au White Rock Minerals Ltd (**"White Rock"** or the **"Company"**) is pleased to provide an update on exploration activities currently underway at its 100% owned highgrade zinc VMS project at Red Mountain in Alaska.

Reconnaissance work has discovered and is now currently focused at the Hunter prospect where a 60cm wide massive sulphide outcrop rich in sphalerite (zinc) and galena (lead) (Figure 1) has been observed at surface. This massive sulphide extends over 500m of strike and is hosted within a graphitic schist that can be traced over 1km of strike. Portable XRF analysis of soil samples returned up to **24.3% Zn, 2.4% Pb, 1.5% Cu & 249ppm Ag**. Rock chip assays are pending.

CSAMT geophysics lines have been completed across this favourable horizon with a subtle conductivity anomaly coincident with the massive sulphide. The massive sulphide occurs along a steep talus slope where there is little outcrop. Prospecting along the horizon has mapped out the favourable graphitic host. Subsequent hand trenching has confirmed the presence of massive sulphide, both *in situ* and as float interpreted to be close to the source along the entire 500m length of the horizon defined to date.

Drilling is now planned to test this massive sulphide outcrop down dip, primarily to acquire geological information with which to better interpret and plan follow-up drilling.




Figure 1: Hunter prospect showing the massive sulphide mineralisation outcrop rich in galena (lead) and sphalerite (zinc)

MD & CEO Matt Gill said "While a lot of focus and interest is on the diamond drilling we are doing, the background work by the reconnaissance mapping and geochemical sampling crew is key to our next discovery.

To date, this crew has mapped some 30 square kilometres of terrain on foot (out of our 143kms² tenement package), and taken over 1,000 soil and rock samples. Identifying this potentially high-grade massive zinc and lead sulphide rock outcrop is exactly what we are after.

What is exciting is that our on-ground recon crew has to date covered just 20% of our strategic tenement package and already identified some seven areas of interest.

Proof of concept of course will be when we test this with the drill bit."

P PO Box 195 Ballarat Victoria 3353 Australia



Reconnaissance and Surface Geochemistry

Prospectivity analysis of the Red Mountain VMS project has utilised several datasets to generate numerous targets for follow-up on-ground assessment. The primary datasets used were the Government of Alaska acquired airborne DIGHEM geophysics data from 2007, historic surface geochemistry (predominantly soil surveys) and whole rock lithogeochemical data. Together, the assessment of this data by a range of experts including Dr Jim Franklin and Condor Consulting has generated a series of prioritised target areas for assessment and follow-up field work to provide drill targets during 2018 (refer ASX Announcement "*White Rock Identifies Multiple Zinc-Silver VMS Targets*" dated 13 September 2016).

On-ground geological reconnaissance has been ongoing since the commencement of this year's field activities in late May. Geological crews have undertaken field inspections of targets to both validate historical mapping and surface sampling and in addition, prioritise the discovery of new zones of mineralisation not previously known using the desktop targets generated from this historic data as a starting point. The primary aim for this geological reconnaissance has been to gather sufficient data to generate new targets for additional CSAMT geophysics. Potentially, this would then lead to follow-up drill testing during the 2018 field season, and therefore provide the greatest chance to make a new discovery that has the potential to add resources in addition to the known Resource at Dry Creek and West Tundra.

To date, geological reconnaissance and surface sampling has successfully confirmed historic targets with previous drilling, where there is potential to test along strike and down-dip. In addition, sampling has also included orientation work to provide background fingerprinting with respect to the known mineralisation at Dry Creek and West Tundra. To date, some seven areas of interest have been identified from the Company's on-ground work. Results of interest include:

- The Dry Creek South prospect where a zone of alteration is associated with historic base metal soil anomalism that has been confirmed by portable XRF analyses. Rock chip grab sampling returned assays up to 12.8% Zn, 34g/t Ag, 1.1% Pb, 0.02g/t Au & 0.7% Cu. Portable XRF analysis of soil samples returned up to 168ppm Zn, 1,458ppm Pb & 100ppm Cu.
- The **Dry Creek East** prospect where soil sampling has confirmed the continuation of an anomalous trend. Portable XRF analysis of soil samples returned up 1,562ppm Zn, 275ppm Pb &68ppm Cu, providing indicative levels of anomalism for reference to new targets defined by portable XRF analysis of soil samples.
- At the West Tundra prospect the main VMS time horizon exposure at surface shows minimal evidence of massive sulphide mineralisation. The exposure is less than 100m up-dip from zinc-rich massive sulphide mineralisation. Two profiles of soil samples were collected across the VMS stratigraphic time horizon to provide a geochemical fingerprint with which to assess other favourable VMS time horizons identified throughout the tenement package. Portable XRF analysis of soil samples returned up to 2,978ppm Zn, 2,602ppm Pb & 94ppm Cu.
- At **West Tundra**, orientation sampling was also completed to determine whether there is a geochemical signature that can be identified above the hangingwall and Tertiary sedimentary cover. Results have provided a promising analytical technique that White Rock will now look to apply on targets with a similar geologic setting along the northern limb of the regional East Bonnifield syncline which also sits within White Rock's strategic tenement land holding.

A 24 Skipton Street Ballarat Victoria 3350 Australia ⊤ (03) 5331 4644

P PO Box 195 Ballarat Victoria 3353 Australia

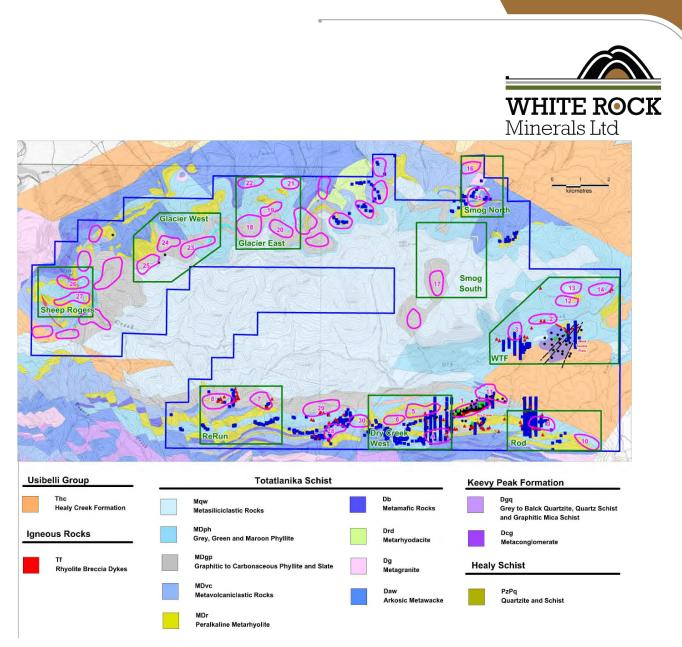


Figure 2: Location of surface geochemical sampling: blue squares for soil samples and red triangles for rock chip grab samples, including the surface projection of massive sulphide mineralisation at Dry Creek and West Tundra, the regional geochemical target areas defined by geochemical alteration (green squares) and the high priority DIGHEM conductors (pink polygons) on the DGGS geology map (after Freeman et al., 2016.

To date, geological reconnaissance and surface sampling has successfully added new targets for drill testing at:

- The **Ram prospect** where newly discovered massive sulphide float has been discovered and traced back to a proximal source position within a steep talus slope between the Dry Creek South and the main Dry Creek massive sulphide lenses. Rock chip grab sampling returned assays up to **27.1% Zn**, **152g/t Ag**, **8.2% Pb**, **0.3g/t Au & 0.6% Cu**.
- The Megan's Draw prospect where a zone of alteration is associated with historic base metal soil anomalism that has been confirmed by portable XRF analyses. Rock chip grab sampling returned assays up to 0.3% Zn, 8g/t Ag & 0.2% Pb. Portable XRF analysis of soil samples returned up to 1,331ppm Zn, 2,240ppm Pb & 625ppm Cu.
- The **South Platypus prospect** where a zone of alteration including semi-massive sulphide gossan outcrop has been discovered with coincident portable XRF base metal anomalism in soils. The zone has been traced over 1km of strike with evidence of chalcopyrite (copper) associated with the alteration zone. Portable XRF analysis of soil samples returned up to 617ppm Zn, 1,698ppm Pb & 154ppm Cu.



• The Hunter prospect where a 60cm wide massive sulphide outcrop rich in galena (lead) and sphalerite (zinc) (Figure 1) has been discovered within graphitic schist that can be traced over 500m of strike. Rock chip assays are pending. Portable XRF analysis of soil samples returned up to 24.3% Zn, 2.4% Pb, 1.5% Cu & 249ppm Ag.

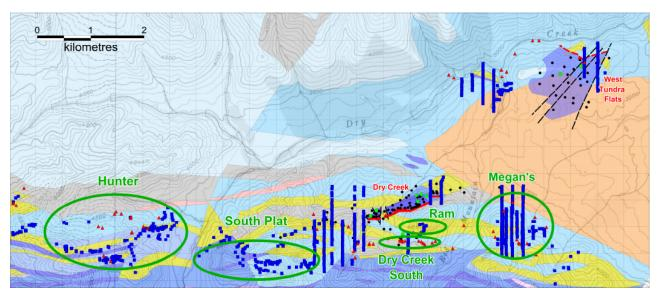


Figure 3: Location of new prospects identified from surface reconnaissance and surface geochemical sampling: blue squares for soil samples and red triangles for rock chip grab samples, including the surface projection of massive sulphide mineralisation at Dry Creek and West Tundra, on the DGGS geology map (after Freeman et al., 2016), refer Figure 2 for legend.

Geophysics Update

On-ground orientation geophysics completed across the known mineralisation at the Dry Creek deposit in early June confirmed that mineralisation is coincident with clearly defined conductivity anomalies. Figure 4 highlights the coincidence of the CSAMT conductivity anomaly with massive sulphide mineralisation at the Discovery lens intersected in both historic drill holes and DC18-79 drilled earlier in 2018, which intersected **4.7m @ 19.5% zinc, 7.8% lead, 466g/t silver, 6.9g/t gold and 1.5% copper for 49.7% ZnEq¹** in the core of the CSAMT anomaly. The coincidence of conductivity and massive sulphide mineralisation rich in sphalerite has provided confidence in applying the CSAMT technique to define other targets for drill testing in new prospective areas prioritised by favourable geological observations and anomalous surface geochemistry.

White Rock has now applied the rapid acquisition of CSAMT data across priority target areas, with 30 line-km of CSAMT done along 27 separate lines (Figure 5). The CSAMT tool is proving to be highly effective in mapping geology in addition to assisting the prioritisation of targets through the integration of geological, geochemical and CSAMT data ahead of drilling.

CSAMT data acquisition is continuing on new target areas such as South Plat and at Hunters, and is intended to be continued as a prioritisation tool for areas of interest identified from geological reconnaissance and geochemical sampling, as well as being applied across broad areas of interpreted alteration where steep talus slopes might conceal the presence of new targets.

A 24 Skipton Street Ballarat Victoria 3350 Australia ⊤ (03) 5331 4644

P PO Box 195 Ballarat Victoria 3353 Australia



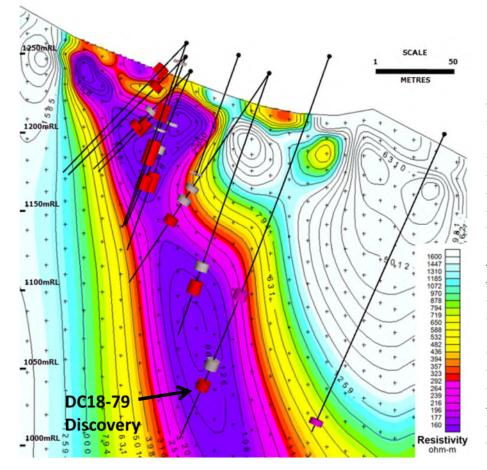


Figure 4: Oblique section looking west southwest (250° true) showing the 2D inversion model of CSAMT resistivity data with the highest conductivity response highlighted in purple. View is along strike of the main Discovery horizon of massive sulphide mineralisation and shows the coincidence with massive sulphide drill hole *intercepts for the Discovery* (red drill trace), Copper (grey drill trace) and Fosters (pink drill trace) zones projected along strike. The massive sulphide intercept in DC18-79 reported in this announcement is labelled.

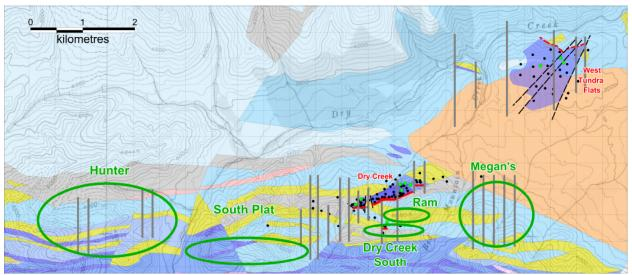


Figure 5: Location of new prospects identified from surface reconnaissance, CSAMT lines (grey) and surface geochemical sampling: blue squares for soil samples and red triangles for rock chip grab samples, including the surface projection of massive sulphide mineralisation at Dry Creek and West Tundra, on the DGGS geology map (after Freeman et al., 2016), refer Figure 2 for legend.

A 24 Skipton Street Ballarat Victoria 3350 Australia ⊤ (03) 5331 4644

P PO Box 195 Ballarat Victoria 3353 Australia

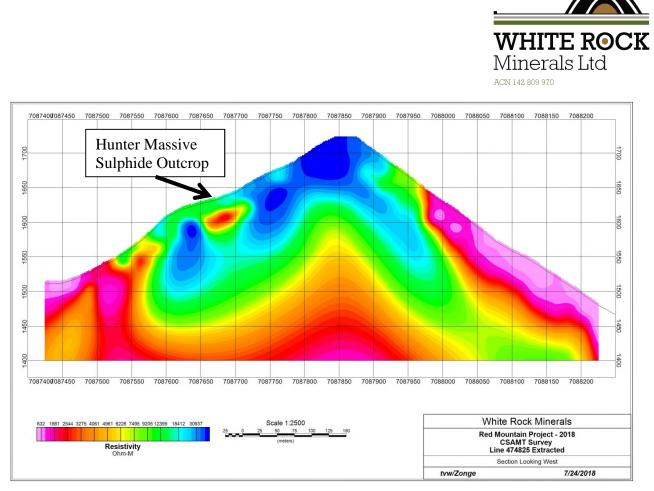


Figure 6: Preliminary 2D inversion model of CSAMT resistivity data on line 474825 East (UTM WGS84 coordinates) over the Hunter prospect showing the subtle conductivity feature coincident with the massive sulphide outcrop.

Competent Persons Statement

The information in this report that relates to exploration results is based on information compiled by Mr Rohan Worland who is a Member of the Australian Institute of Geoscientists and is a consultant to White Rock Minerals Ltd. Mr Worland has sufficient experience which is relevant to the style of mineralisation and type of deposit under consideration and to the activity which he is undertaking to qualify as a Competent Person as defined in the 2012 Edition of the 'Australasian Code for Reporting of Exploration Results, Mineral Resources and Ore Reserves'. Mr Worland consents to the inclusion in the report of the matters based on this information in the form and context in which it appears.

> A 24 Skipton Street Ballarat Victoria 3350 Australia

⊤ (03) 5331 4644

P PO Box 195 Ballarat Victoria 3353 Australia



About Red Mountain (as more fully set out in the ASX Announcement dated 15 February 2016)

- The Red Mountain Project is located in central Alaska, 100km south of Fairbanks, in the Bonnifield Mining District. The tenement package comprises 230 mining claims over a total area of 143km².
- The Red Mountain Project contains polymetallic VMS mineralisation rich in zinc, silver and lead, with potential for significant gold and copper.
- Mineralisation occurs from surface and is open along strike and down-dip.
- White Rock used historical drilling to determine a maiden JORC 2012 Mineral Resource estimate for the Dry Creek and West Tundra Flats deposit (ASX



Announcement 26th April 2017). The Inferred Mineral Resource contains an impressive base metal and precious metal content with 678,000t zinc, 286,000t lead, 53.5 million ounces silver and 352,000 ounces gold.

Prospect	Cut-off	Tonnage	ZnEq ³	Zn	Pb	Ag	Cu	Au	ZnEq	Zn	Pb	Ag	Cu	Au
		Mt	%	%	%	g/t	%	g/t	kt	kt	kt	Moz	kt	koz
Dry Creek Main	1% Zn	9.7	5.3	2.7	1.0	41	0.2	0.4	514	262	98	12.7	15	123
West Tundra Flats	3% Zn	6.7	14.4	6.2	2.8	189	0.1	1.1	964	416	188	40.8	7	229
Dry Creek Cu Zone	0.5% Cu	0.3	3.5	0.2	0.04	4.4	1.4	0.1	10	0.5	0.1	0.04	4	1
Total		16.7	8.9	4.1	1.7	99	0.2	0.7	1,488	678	286	53.5	26	352

Table 1 - Red Mountain April 2017 Inferred Mineral Resource Estimate²

Table 2 - Red Mountain April 2017 Inferred Mineral Resource Estimate² at a 3% Zn Cut-off (contained within Table 1, not additional)

Prospect	Cut-off	Tonnage	ZnEq ³	Zn	Pb	Ag	Cu	Au	ZnEq	Zn	Pb	Ag	Cu	Au
		Mt	%	%	%	g/t	%	g/t	kt	kt	kt	Moz	kt	koz
Dry Creek Main	3% Zn	2.4	8.7	4.7	1.9	69	0.2	0.4	211	115	46	5.3	5	32
West Tundra Flats	3% Zn	6.7	14.4	6.2	2.8	189	0.1	1.1	964	416	188	40.8	7	229
Total		9.1	12.9	5.8	2.6	157	0.1	0.9	1,176	531	234	46.1	12	260

² The Red Mountain Mineral Resource information was prepared and first disclosed under the JORC Code 2012 as per the ASX Announcement by White Rock Minerals Ltd on 26th April 2017.

³ Zinc equivalent grades are estimated using long-term broker consensus estimates compiled by RFC Ambrian as at 20 March 2017 adjusted for recoveries derived from historical metallurgical testing work and calculated with the formula:

ZnEq =100 x [(Zn% x 2,206.7 x 0.9) + (Pb% x 1,922 x 0.75) + (Cu% x 6274 x 0.70) + (Ag g/t x (19.68/31.1035) x 0.70) + (Au g/t x (1,227/31.1035) x 0.80)] / (2,206.7 x 0.9).

White Rock is of the opinion that all elements included in the metal equivalent calculation have reasonable potential to be recovered and sold.

⊤ **(**03**)** 5331 4644

P PO Box 195 Ballarat Victoria 3353 Australia



- Good preliminary metallurgical recoveries of >90% zinc, >75% lead, >80% gold, >70% silver and >70% copper.
- Previous drilling highlights (ASX Announcement 15th February 2016) include:

Dry Creek

- 4.6m @ 23.5% Zn, 531g/t Ag, 8.5% Pb, 1.5g/t Au & 1.0% Cu from 6.1m
- $\circ~~$ 5.5m @ 25.9% Zn, 346g/t Ag, 11.7% Pb, 2.5g/t Au & 0.9% Cu from 69.5m
- 7.1m @ 15.1% Zn, 334g/t Ag, 6.8% Pb, 0.9g/t Au & 0.3% Cu from 39.1m

West Tundra Flats

- o 1.3m @ 21.0% Zn, 796g/t Ag,9.2% Pb, 10.2g/t Au & 0.6% Cu from 58.6m
- o 3.0m @ 7.3% Zn, 796g/t Ag, 4.3% Pb, 1.1g/t Au & 0.2% Cu from160.9m
- o 1.7m @ 11.4% Zn, 372g/t Ag, 6.0% Pb, 1.7g/t Au & 0.2% Cu from 104.3m

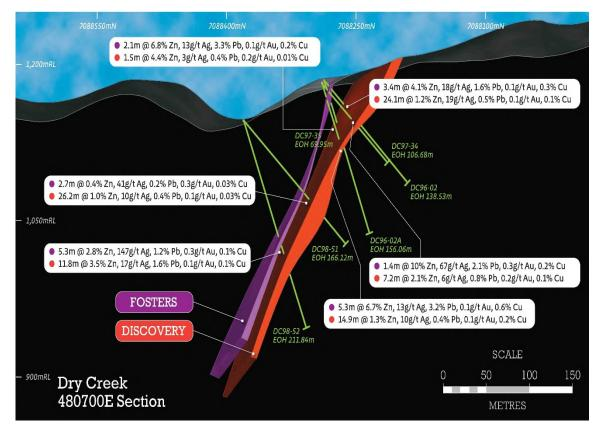


Figure 7: Cross-section 480,700E looking towards the east through the Dry Creek deposit showing the geometry of the Fosters and Discovery mineralised massive sulphide lenses and drill intercepts.

A 24 Skipton Street Ballarat Victoria 3350 Australia ⊤ (03) 5331 4644

P PO Box 195 Ballarat Victoria 3353 Australia



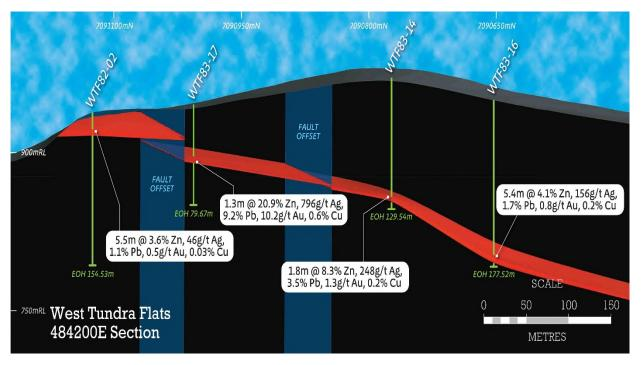


Figure 8: Cross-section 484,200E looking towards the east through the West Tundra Flats deposit showing the mineralised massive sulphide lens and drill intercepts.

- VMS deposits typically occur in clusters ("VMS camps"). Deposit sizes within camps typically follow a log normal distribution, and deposits within camps typically occur at regular spacing. The known deposits at Dry Creek and West Tundra Flats provide valuable information with which to vector and target additional new deposits within the Red Mountain camp.
- Interpretation of the geologic setting indicates conditions that enhance the prospectivity for gold-rich mineralisation within the VMS system at Red Mountain. Gold mineralisation is usually found at the top of VMS base metal deposits or adjacent in the overlying sediments. Gold bearing host rocks are commonly not enriched in base metals and consequently often missed during early exploration sampling. This provides an exciting opportunity for potential further discoveries at Red Mountain.
- White Rock sees significant discovery potential, given the lack of modern day exploration at Red Mountain. This is further enhanced by the very nature of VMS clustering in camps, and the potentially large areas over which these can occur.

For more information about White Rock and its Projects, please visit our website www.whiterockminerals.com.au or contact: Matt Gill (MD & CEO) or Shane Turner (Company Secretary) Phone: +61 (0)3 5331 4644 Phone: +61 (0)3 5331 4644 Email: info@whiterockminerals.com.au

> A 24 Skipton Street Ballarat Victoria 3350 Australia

т (03) 5331 4644 Р РО Во Victor

P PO Box 195 Ballarat
 Victoria 3353 Australia

APPENDIX 1: JORC CODE, 2012 EDITION - TABLE 1

Section 1 Sampling Techniques and Data

Criteria	JORC Code explanation	Commentary
Sampling techniques	 Nature and quality of sampling (eg cut channels, random chips, or specific specialised industry standard measurement tools appropriate to the minerals under investigation, such as down hole gamma sondes, or handheld XRF instruments, etc). These examples should not be taken as limiting the broad meaning of sampling. Include reference to measures taken to ensure sample representativity and the appropriate calibration of any measurement tools or systems used. Aspects of the determination of mineralisation that are Material to the Public Report. In cases where 'industry standard' work has been done this would be relatively simple (eg 'reverse circulation drilling was used to obtain 1 m samples from which 3 kg was pulverised to produce a 30 g charge for fire assay'). In other cases more explanation may be required, such as where there is coarse gold that has inherent sampling problems. Unusual commodities or mineralisation types (eg submarine nodules) may warrant disclosure of detailed information. 	 Soil samples are taken from within 200mm below surface. Soil samples are analysed using a handheld Olympus Delta XRF analyser, calibrated in "Soil" mode. Rock chip samples are grab samples. Rock chip samples are submitted to ALS (Fairbanks) for preparation and analysis.
Drilling techniques	 Drill type (eg core, reverse circulation, open-hole hammer, rotary air blast, auger, Bangka, sonic, etc) and details (eg core diameter, triple or standard tube, depth of diamond tails, face- sampling bit or other type, whether core is oriented and if so, by what method, etc). 	Not applicable as no new drill results are being reported.
Drill sample recovery	 Method of recording and assessing core and chip sample recoveries and results assessed. Measures taken to maximise sample recovery and ensure representative nature of the samples. Whether a relationship exists between sample recovery and grade and whether sample bias may have occurred due to preferential loss/gain of fine/coarse material. 	 Not applicable as no new drill results are being reported.
Logging	 Whether core and chip samples have been geologically and geotechnically logged to a level of detail to support appropriate Mineral Resource estimation, mining studies and metallurgical studies. Whether logging is qualitative or quantitative in nature. Core (or costean, channel, etc) photography. The total length and percentage of the relevant intersections logged. 	 Not applicable as no new drill results are being reported.
Sub-sampling techniques and sample preparation	 If core, whether cut or sawn and whether quarter, half or all core taken. If non-core, whether riffled, tube sampled, rotary split, etc and whether sampled wet or dry. For all sample types, the nature, quality and appropriateness of the sample preparation technique. Quality control procedures adopted for all subsampling stages to maximise representativity of samples. Measures taken to ensure that the sampling is representative of the in situ material collected, including for instance results for field duplicate/second-half sampling. Whether sample sizes are appropriate to the grain size of the material being sampled. 	 Soil samples do not undergo any sample preparation. Rock chip samples are submitted to ALS (Fairbanks) and undergo standard industry procedure sample preparation (crush, pulverise and split) appropriate to the sample type and mineralisation style. Full QAQC system is in place for rock chip assays to determine accuracy and precision of assays No field duplicate samples are collected. Sample sizes are appropriate to the grain size of the material being sampled.

Criteria	JORC Code explanation	Commentary
Quality of assay data and laboratory tests	 The nature, quality and appropriateness of the assaying and laboratory procedures used and whether the technique is considered partial or total. For geophysical tools, spectrometers, handheld XRF instruments, etc, the parameters used in determining the analysis including instrument make and model, reading times, calibrations factors applied and their derivation, etc. Nature of quality control procedures adopted (eg standards, blanks, duplicates, external laboratory checks) and whether acceptable levels of accuracy (ie lack of bias) and precision have been established. 	 Soil samples are analysed with a handheld Olympus Delta XRF analyser on "Soil" mode, using three beams, each with 10 second duration to give a total analysing time of 30 seconds. Results are considered to be near- total. The handheld XRF is calibrated in "Soil" mode. No quality control samples are inserted in the soil samples analysed by handheld XRF. Acceptable levels of accuracy have been established through validation of handheld XRF analyses with laboratory assays of historical soils. Rock chip samples are submitted to ALS (Fairbanks) for analysis. Au is assayed by technique Au-AA25 (30g by fire assay and AAS finish). Multi-element suite of 48 elements including Ag is assayed by technique ME- MS61 (1g charge by four acid digest and ICP-MS finish). Over limit samples for Ag, Cu, Pb and Zn are assayed by technique OG62 (0.5g charge by four acid digest and ICP-AES or AAS finish) to provide accurate and precise results for the target element. Fire assay for Au by technique Au-AA25 is considered total. Multi-element assay by technique ME-MS61 and OG62 are considered near-total for all but the most resistive minerals (not of relevance). The nature and quality of the analytical technique is deemed appropriate for the mineralisation style. Full QAQC system is in place for rock chip sample assays including blanks and standards (relevant certified reference material). Acceptable levels of accuracy and precision have been established. Geophysics CSAMT Survey Specifications o Controlled-Source, Audio-Frequency, Magnetotelluric (CSAMT) survey. Array: Scalar broadside, spreads consisting of four Ex and one Hy. Line Orientation: north-south, Ex downline, + to north, Hy Crossline, + to west. Receiver Dipole Length: 25m, station spacing: 25m. Frequency Range: 1 Hz to 8192 Hz, in binary increments. Transmitter Voltage: 650 A. Receiver: Zonge GDT-3224, 8 chann
Verification of sampling and assaying	 The verification of significant intersections by either independent or alternative company personnel. The use of twinned holes. Documentation of primary data, data entry procedures, data verification, data storage (physical and electronic) protocols. Discuss any adjustment to assay data. 	 Sample information is documented in field notebooks and subsequently entered into the digital database. Soil sample results are downloaded directly from the handheld XRF and merged into the database. Rock chip assay results are downloaded directly form ALS and merged into the database. All hard copy data is filed and stored. Digital data is filed and stored with routine local and remote backups. No adjustment to assay data is undertaken.
Location of data points	 Accuracy and quality of surveys used to locate drill holes (collar and down-hole surveys), trenches, mine workings and other locations used in Mineral Resource estimation. Specification of the grid system used. Quality and adequacy of topographic control. 	 Sample locations are collected using a handheld GPS (accuracy +/- 5m). All sample locations are UTM (NAD27 for Alaska Zone 6 datum).
Data spacing and distribution	 Data spacing for reporting of Exploration Results. Whether the data spacing and distribution is sufficient to establish the degree of geological and grade continuity appropriate for the Mineral Resource and Ore Reserve estimation procedure(s) and classifications applied. Whether sample compositing has been applied. 	 Data spacing is variable and appropriate to the purpose of sample survey type. Sample compositing is not applicable in reporting exploration results.

Criteria	JORC Code explanation	Commentary
Orientation of data in relation to geological structure	 Whether the orientation of sampling achieves unbiased sampling of possible structures and the extent to which this is known, considering the deposit type. If the relationship between the drilling orientation and the orientation of key mineralised structures is considered to have introduced a sampling bias, this should be assessed and reported if material. 	 No significant orientation based sampling bias is known at this time. Mineralisation is dominantly orientated parallel to bedding.
Sample security	The measures taken to ensure sample security.	 Soil samples are collected in plastic bags in the field and analysed at camp using the handheld XRF. Rock chips samples are secured in bags with a security seal that is verified on receipt by ALS using a chain of custody form.
Audits or reviews	The results of any audits or reviews of sampling techniques and data.	No audits or reviews have been completed to date.

Section 2 Reporting of Exploration Results

Criteria	JORC Code explanation	Commentary
Mineral tenement and land tenure status	 Type, reference name/number, location and ownership including agreements or material issues with third parties such as joint ventures, partnerships, overriding royalties, native title interests, historical sites, wilderness or national park and environmental settings. The security of the tenure held at the time of reporting along with any known impediments to obtaining a licence to operate in the area. 	 The Red Mountain Project comprises 206 mining locations and 24 leasehold locations in the State of Alaska ('the Tenements'). The Tenements are owned by White Rock (RM) Inc., a 100% owned subsidiary of Atlas Resources Pty Ltd, which in turn is a 100% owned subsidiary of White Rock Minerals Ltd. The Tenements are subject to an agreement with Metallogeny Inc, that requires further cash payments of US\$850,000 over 3 years and further exploration expenditure totalling US\$900,000 over 3 years. The agreement also includes a net smelter return royalty payment to Metallogeny Inc. of 2% NSR with the option to reduce this to 1% NSR for US\$1,000,000. The Tenements are subject to an agreement with Sandfire Resources NL ("Sandfire") whereby Sandfire have an exclusive option to enter an earn-in joint venture agreement, which option may be exercised prior to 31 December 2018. If the option is exercised Sandfire can earn 51% by funding A\$20 million over four years, with a minimum expenditure of A\$6 million during the first year. Sandfire can then earn 70% by electing to fund a further \$A10 million and delivering a pre-feasibility study over an additional two years, with an option to extend the time period a further year under certain circumstances. White Rock can elect to contribute at 30% or if not Sandfire can sole fund to earn 80% by completing a definitive feasibility study. White Rock can elect to contribute at 20% or if not Sandfire can sole fund to earn 80% by sole funding to production with White Rock's retained interest of 10% earnt from project cash flow.
Exploration done by other parties	Acknowledgment and appraisal of exploration by other parties.	 The Red Mountain project has seen significant exploration conducted by Resource Associates of Alaska Inc. ("RAA"), Getty Mining Company ("Getty"), Phelps Dodge Corporation ("Phelps Dodge"), Houston Oil and Minerals Exploration Company ("HOMEX"), Grayd Resource Corporation ("Grayd") and Atna Resources Ltd ("Atna"). All historical work has been reviewed, appraised and integrated into a database. A selection of historic core has been resampled for QAQC purposes. Data is of sufficient quality, relevance and applicability.
Geology	 Deposit type, geological setting and style of mineralisation. 	 Volcanogenic massive sulphide ("VMS") mineralisation located in the Bonnifield District, located in the western extension of the Yukon Tanana terrane. The regional geology consists of an east-west trending schist belt of Precambrian and Palaeozoic metasedimentary and volcanic rocks. The schist is intruded by Cretaceous granitic rocks along with Tertiary dikes and plugs of intermediate to mafic composition. Tertiary and Quaternary sedimentary rocks with coal bearing horizons cover portions of the older rocks. The VMS mineralisation is most commonly located in the upper portions of the Totatlanika Schist which is of Carboniferous to Devonian age.

Criteria	JORC Code explanation	Commentary
Drill hole Information	 A summary of all information material to the understanding of the exploration results including a tabulation of the following information for all Material drill holes: easting and northing of the drill hole collar elevation or RL (Reduced Level – elevation above sea level in metres) of the drill hole collar dip and azimuth of the hole down hole length and interception depth hole length. If the exclusion of this information is justified on the basis that the information is not Material and this exclusion does not detract from the understanding of the report, the Competent Person should clearly explain why this is the case. 	Not applicable as no new drill results are being reported.
Data aggregation methods	 In reporting Exploration Results, weighting averaging techniques, maximum and/or minimum grade truncations (eg cutting of high grades) and cut-off grades are usually Material and should be stated. Where aggregate intercepts incorporate short lengths of high grade results and longer lengths of low grade results, the procedure used for such aggregation should be stated and some typical examples of such aggregations should be shown in detail. The assumptions used for any reporting of metal equivalent values should be clearly stated. 	 No aggregation methods were used in the reporting of results.
Relationship between mineralisation widths and intercept lengths	 These relationships are particularly important in the reporting of Exploration Results. If the geometry of the mineralisation with respect to the drill hole angle is known, its nature should be reported. If it is not known and only the down hole lengths are reported, there should be a clear statement to this effect (eg 'down hole length, true width not known'). 	 Not applicable as the results being reported do not relate to widths or intercept lengths of mineralisation.
Diagrams	 Appropriate maps and sections (with scales) and tabulations of intercepts should be included for any significant discovery being reported These should include, but not be limited to a plan view of drill hole collar locations and appropriate sectional views. 	Appropriate maps are included in the body of the report.
Balanced reporting	 Where comprehensive reporting of all Exploration Results is not practicable, representative reporting of both low and high grades and/or widths should be practiced to avoid misleading reporting of Exploration Results. 	 Maps showing individual sample locations are included in the report. All results considered significant are reported.
Other substantive exploration data	 Other exploration data, if meaningful and material, should be reported including (but not limited to): geological observations; geophysical survey results; geochemical survey results; bulk samples – size and method of treatment; metallurgical test results; bulk density, groundwater, geotechnical and rock characteristics; potential deleterious or contaminating substances. 	 Other relevant and material information has been reported in this and earlier reports.
Further work	 The nature and scale of planned further work (eg tests for lateral extensions or depth extensions or large-scale step-out drilling). Diagrams clearly highlighting the areas of possible extensions, including the main geological interpretations and future drilling areas, provided this information is not commercially sensitive. 	 Field crews are actively completing reconnaissance mapping, surface sampling and electrical geophysics of new targets. Drill testing of a number of new targets is underway during the September 2018 Quarter.