ABN: 53 117 086 745

13 July 2017

First deep drill hole at Edna Beryl intersects visible sulphides

Highlights

- Diamond drill hole EBWDD064 has intersected 15.6m (from 287.4m down the drill hole) of brecciated hematite-quartz-chlorite ironstone containing visible pyrite, chalcopyrite and possibly bismuthinite
- This intersection is 108m vertically below the closest drill hole in ironstone 4 at Edna Beryl and represents a substantial down dip extension
- Drilling program continues and is planned to test similar down dip extensions in ironstones 3 and 1
- Emmerson's first mine opening at Edna Beryl scheduled for 13 July

Emmerson Resources Limited ("Emmerson" ASX: ERM) is pleased to announce that the first deep diamond drill hole has intersected ironstone 4 at Edna Beryl within its Tennant Creek project in the Northern Territory (fig 1 & 2). This intersection is 108m below the next closest drill hole, EBWDD054 which intersected 1m at 1.96g/t gold from 176m plus 2m at 0.33g/t gold, 2.11% copper and 2.06% bismuth from 197m, including 1m at 2.6% Bi, (ASX: 21/02/2017). This is consistent with our exploration and metal zonation model whereby Bi is typically a strong pathfinder to bonanza gold. Drilling continues in mineralisation and will test similar, projected down dip extensions in ironstone 3 and 1 (fig 3).

The opening of the Edna Beryl Mine by the Minister for Primary Industry and Resources, the Hon Ken Vowles marks a transformational event for Emmerson. This will be the first new gold mine in the Northern Territory for over a decade and the transition of Emmerson from an explorer (fig 4). Mining at Edna Beryl is being undertaken by an operator specialising in small mines (the Edna Beryl Mining Company) under a tribute agreement. The agreement relates to a 3D envelope around the shallow mineralisation. Drilling last year has greatly extended the mineralisation beyond this 3D envelope (fig 5). This opens up the possibility of either expanding the current "tribute" mining area or, if the assay results from this round of drilling are positive, contemplating a larger scale development. Emmerson's share of the revenue from the Tribute Agreement is proportional to the final amount of gold extracted and its equity in the Tennant Creek Mineral Field JV (currently 100% until Evolution completes their earn-in).

The Government is also conducting a feasibility study into establishing a Central Milling Facility at Tennant Creek – which would provide a clear pathway to the production of gold and stimulate additional mine development and exploration in the region.

Edna Beryl represents the third discovery by Emmerson (and partners) of high grade, hematite-chlorite hosted gold and copper-gold mineralisation. It not only supports our exploration model but ushers in a new generation of deposits that have remained largely undetected by previous explorers.

About Tennant Creek and Emmerson Resources

Emmerson is a leading gold and copper gold explorer with projects in the Northern Territory and New South Wales and is led by a board and management group of experienced Australian mining executives including former MIM and WMC mining executive Andrew McIlwain (non-executive chairman), and former senior BHP Billiton and WMC executive Rob Bills (Managing Director and CEO).

The Northern Territory projects are centred around the Tennant Creek Mineral Field (TCMF), which is one of Australia's highest grade gold and copper fields producing >5.5 Mozs of gold and >470,000 tonnes of copper from a variety of deposits including Gecko, Orlando, Warrego, White Devil, Chariot and Golden Forty, all of which are within Emmerson Resources (ASX: ERM) exploration and joint venture portfolio. Emmerson's track record of discovery includes copper and gold mineralisation at Goanna, Monitor, Mauretania and more recently, the discovery of very high-grade gold at Edna Beryl - the first discoveries in the TCMF for over a decade.

Emmerson holds 3,000 km² of ground in the TCMF, owns the only gold mill in the region and is in the process of monetising a pipeline of small high-grade exploration targets via a Tribute Agreement with a specialised small mines company. The first of these small mines will be at Edna Beryl, with production to commence in 2017.

Exploration in the TCMF is funded via a Farm-in agreement with Evolution Mining Limited (EVN), where EVN is sole funding exploration expenditure of \$15 million by 31 December 2017 to earn a 65% interest (Stage 1 Farm-in). EVN then has a further option to sole fund a further \$10 million over two years to earn an additional 10% (Stage 2 Farm-in). Emmerson is the operator and manager during the Stage 1 Farm-in.

Emmerson has recently commenced exploration on new gold-copper projects in NSW, identified (with our strategic alliance partner Kenex Limited) from the application of "big multiple independent datasets" – aimed at increasing the probability of discovery through enhanced predictive capability (particularly important in covered terrains). The highly prospective Macquarie Arc hosts >80Mozs gold and >13Mt copper but with these resources heavily weighted to areas of outcrop or limited cover. Emmerson's five exploration projects cover some 1,500 km² of Macquarie Arc rocks and contain many attributes of the known deposits but remain under explored due to historical impediments, including overlying cover (plus farm lands) and a lack of exploration focus. Kadungle is an option (and potential JV) with Aurelia Metals covering 43km² adjacent to Emmerson's Fifield project.

Regulatory Information

The Company does not suggest that economic mineralisation is contained in the untested areas, the information contained relating to historical drilling records have been compiled, reviewed and verified as best as the Company was able. The Company is planning further drilling programs to understand the geology, structure and potential of the untested areas below current mineralisation. The Company cautions investors against using this announcement solely as a basis for investment decisions without regard for this disclaimer.

Competency Statement

The information in this report which relates to Exploration Results is based on information compiled by Mr Steve Russell BSc, Applied Geology (Hons), MAIG, MSEG. Mr Russell is a Member of the Australian Institute of Geoscientists and has sufficient experience which is relevant to the style of mineralisation and types of deposits under consideration and to the activity which he is undertaking to qualify as a Competent Person as defined in the 2004 edition and the 2012 edition of the Australasian Code for Reporting of Exploration Results, Mineral Resources and Ore Reserves. Mr Russell is a full-time employee of the Company and consents to the inclusion in this report of the matters based on his information in the form and context in which it appears.

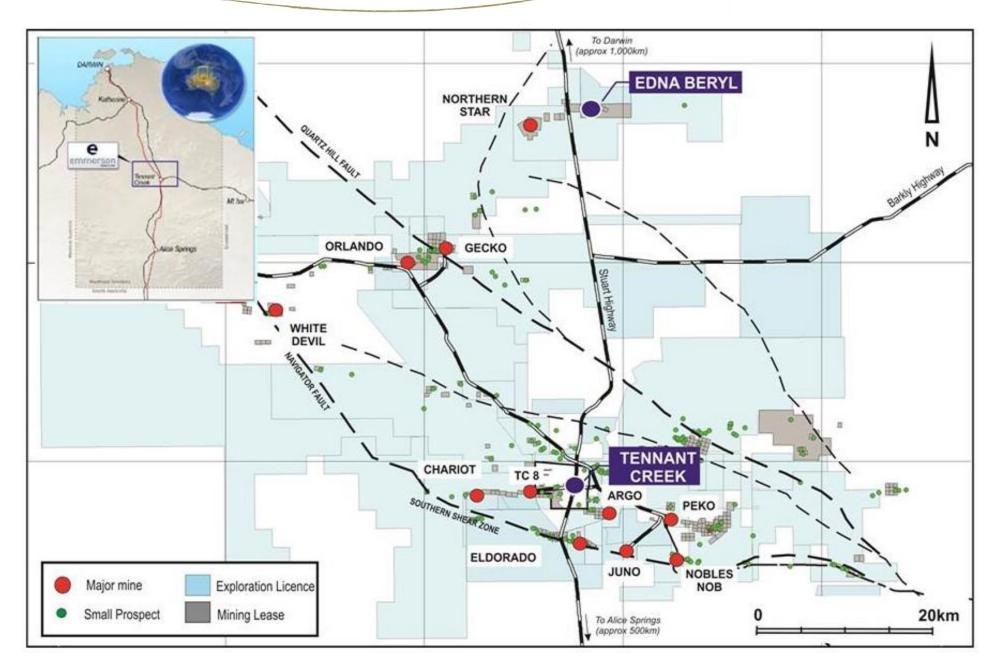


Figure 1: Location of Emmerson's tenement package (light blue) and the Edna Beryl Project Area.

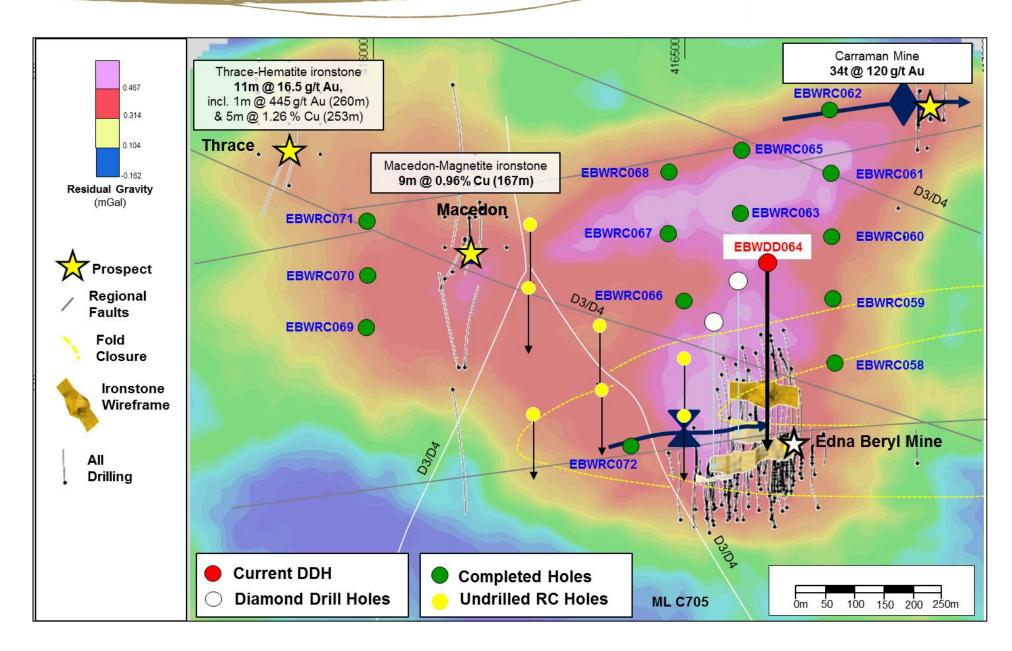


Figure 2: Plan View on residual gravity image of the Edna Beryl Project Area highlighting the locations of the current RC and Deep diamond hole drilling.

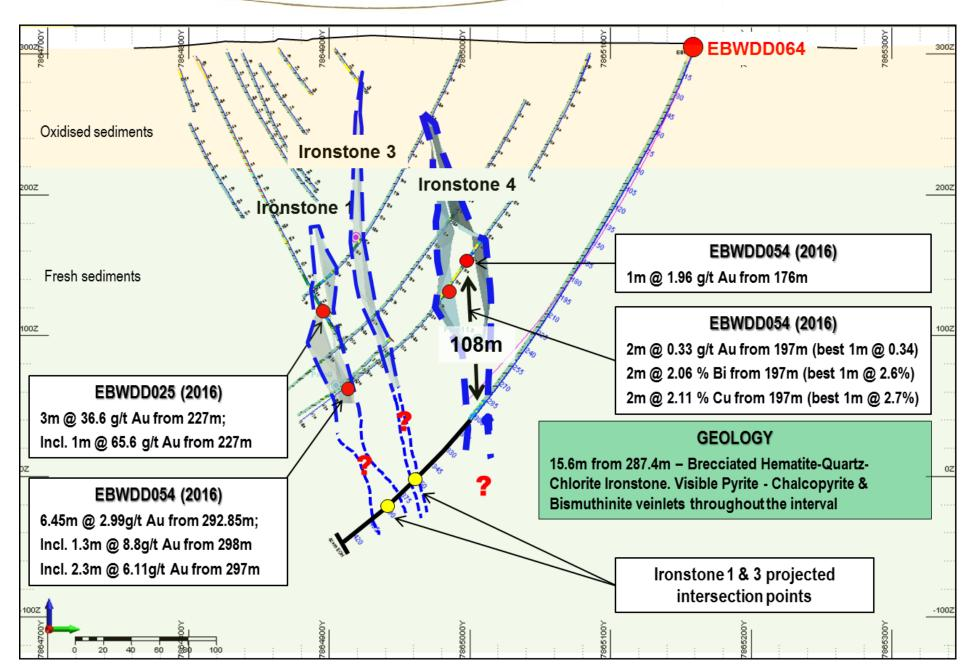


Figure 3: Cross Section of EBWDD064.

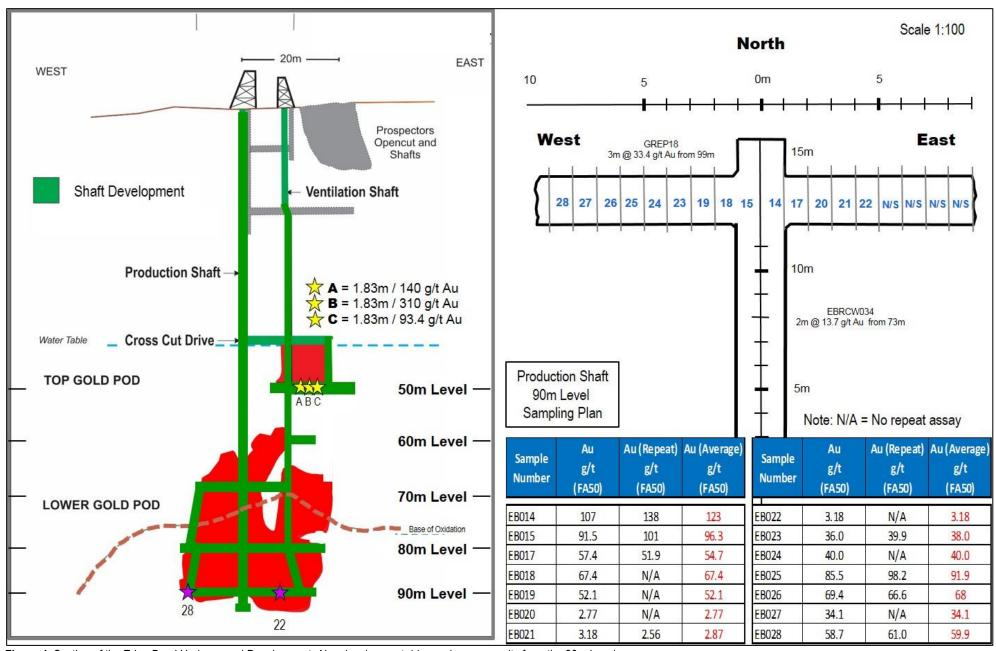


Figure 4: Section of the Edna Beryl Underground Development. Also development drive and assay results from the 90m Level.

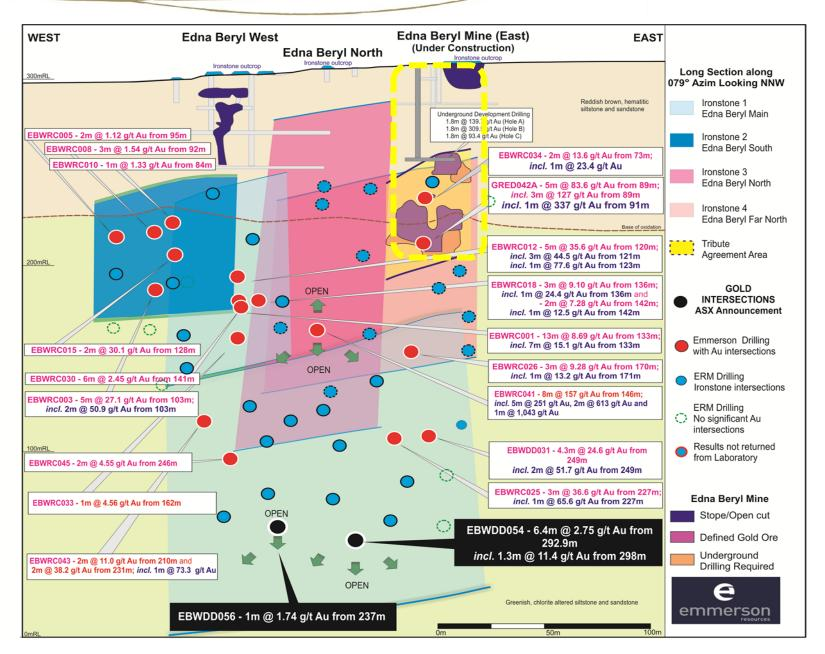


Figure 5: Long section of the Edna Beryl Project - showing 2016 drilling and the Edna Beryl East "small mine" development and tribute area (yellow dotted outline).

 Table 1: Edna Beryl drillhole details.

Hole ID	East (MGA94_53)	North (MGA94_53)	RL AHD	Dip (deg)	AZI mag (deg)	Depth (metres)	Drill Date	Drill Type	Sample Type	Tenement Number
EBWDD064	416586.14	7865382.40	297.49	-69	169	303	12/07/2017	RC/DDH	RC/½ NQ ²	MLC705

TOTAL 303m

SECTION 1 SAMPLING TECHNIQUES AND DATA-EDNA BERYL EXPLORATION TARGET

Criteria	JORC Code explanation	Commentary
Sampling techniques	 Nature and quality of sampling (eg cut channels, random chips, or specific specialised industry standard measurement tools appropriate to the minerals under investigation, such as downhole gamma sondes, or handheld XRF instruments, etc). These examples should not be taken as limiting the broad meaning of sampling. Include reference to measures taken to ensure sample representivity and the appropriate calibration of any measurement tools or systems used. Aspects of the determination of mineralisation that are Material to the Public Report. In cases where 'industry standard' work has been done this would be relatively simple (eg 'reverse circulation drilling was used to obtain 1 m samples from which 3 kg was pulverised to produce a 30 g charge for fire assay'). In other cases more explanation may be required, such as where there is coarse gold that has inherent sampling problems. Unusual commodities or mineralisation types (eg submarine nodules) may warrant disclosure of detailed information. 	 Drill holes (EBWRC001-004) were reported ASX: 19/05/2016. Drill holes (EBWRC005-030) were reported were drilled during the period from 5/06/2016 – 25/06/2016 and reported to the ASX: 02/08/2016. Drill holes (EBWRC033-035, EBWRC038-046, 048, 052,) and EBWDD031-32, DD036-037,DD047 (abandoned), DD049-056and GRED42A were drilled during the period from 16/09/2016 – 21/11/2016. Drilling targets ironstone both to the east and to the west of the known Edna Beryl mineralisation plus confirmation of historical gold intersections and extensions within the Edna Beryl Deeps area (Ironstone 1, formally Panel 3). Holes were angled to optimally test the interpreted shear zone). Drill holes have been drilled at an angle between 60 – 67 degrees and all holes are drilling towards the south. The Edna Beryl Exploration Target has been historically sampled using RAB, Reverse Circulation (RC) and diamond drilling (DD) techniques. 24 RAB holes for 1,140m, 40 Rc/Percussion holes for 5,407 and 28 Diamond holes for 4,827.6m have been completed. The drill hole spacing is nominal 10m x 10m grid spacing. Holes have been angled to optimally test the host shear zone. RC chips (EBWRC001-EBRC030) were riffle split on site to obtain 3m composite samples from which 2.5–3.0kg sample was pulverised (at Genalysis in Alice Springs) to produce a 25g charge for analysis by Aqua Regia digestion / ICP-MS/OES (Au, Ag, Bi, Cu, Fe, Pb, Zn, Mo, U, Se, Sb). Individual 1m (re-split) samples are retained on the drill site. Anomalous zones were individually assayed (re-splits) once 3m composite results are returned. Individual 1m samples are pulverised to produce a 25g charge for analysis by four acid digest with an ICP/OES (Cu, Fe, Pb, Zn) ICP/MS (Ag, Bi, Mo, Sb.) & Fire Assay/AAS (Au) finish. To increase assay turnaround samples reported in this release were collected as 1m samples were pulverised to produce a 25g charg
Drilling techniques	Drill type (eg core, reverse circulation, open-hole hammer, rotary air blast, auger, Bangka, sonic, etc) and details (eg core diameter, triple or standard tube, depth of diamond tails, face-sampling bit or other type, whether core is oriented and if so, by what method, etc).	 15 RC drill holes for 3,118m were drilled in this third drill program (EBWRC033-035, EBWRC038-045, 046, 048,52 & 053). 9 diamond hole pre collars for 2,127m were drilled in this third drill program (EBWDD031-032, 036-037, 047, 049-051, 054-056). 9 diamond holes have been completed for 621.8m (EBWDD031-032, 0378, 049-051, 054 & 056) RC drilling utilizes a 5 ^{3/4} inch, face sampling bit. Diamond drilling utilizes NQ² size drill bit, standard tube. RAB, RC, Diamond drilling & underground air leg drilling accounts for

Criteria	JORC Code explanation	Commentary
Drill sample recovery	Method of recording and assessing core and chip sample recoveries and results assessed. Measures taken to maximise sample recovery and ensure representative nature of the samples. Whether a relationship exists between sample recovery and grade and whether sample bias may have occurred due to preferential loss/gain of fine/coarse material.	Commentary 100% of the current drilling at the Edna Beryl Exploration Target. RC recoveries are logged and recorded in the database and for this program were considered excellent. Diamond drill core were oriented in unbroken ground. Orientation tool was a ori-mark tool. Three vertical air leg holes were spaced at 1m x 1m and drilled to a final depth of 1.83m (ASX: 16 Mar 2016). The diameter of the air leg drill steel outside diameter is 30mm. RC samples are visually checked for recovery, moisture and contamination. No issues were encountered. If any issues or concerns are raised they are discussed at the time with the drilling contractor and also recorded in our database and drilling diary. Recoveries for both diamond and RC drill holes are considered good to excellent. Core recoveries are measured and cross checked against the drillers records. RC samples are collected via a fixed cone splitter that is mounted to the drill rig under a 1200cfm cyclone. The cyclone and splitter are routinely cleaned with more attention spent during the drilling of damp or wet samples. There were no "wet samples" during this program. Drill core is oriented and recovery recorded during geological logging. Emmerson consider that there is evidence for sample bias that may have occurred due to preferential loss/gain of fine/coarse material. Visible (course) gold is identified in sections of historical diamond core so caution is required. Selected core and RC chips and diamond core have been re submitted to the laboratory for screen fire assay to assist with any sample bias.
Logging	 Whether core and chip samples have been geologically and geotechnically logged to a level of detail to support appropriate Mineral Resource estimation, mining studies and metallurgical studies. Whether logging is qualitative or quantitative in nature. Core (or costean, channel, etc) photography. The total length and percentage of the relevant intersections logged. 	 the surface of the cross cut drive. All samples were dry. Sample recovery for RC and Diamond core is considered good and representative. Standard operating procedures are employed by Emmerson for logging RC samples. All RC and DDH samples are lithologically logged in one metre intervals. Drill hole logging data is directly entered into field tough book computers via Logchief software. Look up codes and real time validations reduce the risk of data entry mistakes. Field computer data (the drill log) are uploaded to Emmerson's relational database whereby the data undergoes a further set of validations checks prior to final upload. Standardised codes are used for lithology, oxidation, alteration, veining and presence of sulphide minerals. Structural logging of the RC drill samples was not possible however is possible within sections of the diamond core. Magnetic susceptibility data for all individual 1m RC samples and selected zones of diamond core are collected as per ERM procedure. All RC chips are stored in trays in 1m intervals. All diamond holes are photographed prior to cutting of the drill core. Representative RC chips and diamond core is available to all geologists (a physical reference set) to ensure consistency of logging. All historical drill core and RAB & RC samples was lithologically re logged. A detailed validation of all historical drilling data was completed in 2015 by a full time Emmerson Resources senior geologist. Standardised codes were used for lithology, oxidation, alteration and presence of sulphide minerals.

Criteria	JORC Code explanation	Commentary
Sub-sampling techniques and sample preparation	 If core, whether cut or sawn and whether quarter, half or all core taken. If non-core, whether riffled, tube sampled, rotary split, etc and whether sampled wet or dry. For all sample types, the nature, 	 Structural logging of selected historical diamond drill core was completed in 2016 recording orientation of veins, fractures and lithological contacts. Information on structure type, dip, dip direction, alpha angle, beta angle, texture, shape, roughness and fill material is stored in the structure table of Emmerson's database. Historical and current diamond core is stored in Tennant Creek however several holes (or sections of holes are missing or incomplete. RC chips could not be located. No geological logging was completed on the 3 air leg drill holes however; the samples are described as brick red, heavy ironstone. Standard sampling operating procedures have used by Emmerson during the Edna Beryl West drilling. The sample preparation for both diamond drill and RC samples follows industry best practice in sample preparation involving oven drying, coarse crushing of the sample down to ~10mm followed by pulverisation of the entire sample (total prep) using LM5 grinding mills to a grind size of 85% passing 75 micron. Pulverised material not required by the laboratory (pulps) including
	 quality and appropriateness of the sample preparation technique. Quality control procedures adopted for all sub-sampling stages to maximise representivity of samples. Measures taken to ensure that the sampling is representative of the in situ material collected, including for instance results for field duplicate/second-half sampling. Whether sample sizes are appropriate to the grain size of the material being sampled. 	duplicate samples are returned to ERM, logged into a database and stored undercover at the Tennant Creek office. Coarse rejects are disposed of by the Laboratory. RC and diamond duplicate samples were routinely submitted with duplicate assays returning acceptable comparison results.
Quality of assay data and laboratory tests	 The nature, quality and appropriateness of the assaying and laboratory procedures used and whether the technique is considered partial or total. For geophysical tools, spectrometers, handheld XRF instruments, etc, the parameters used in determining the analysis including instrument make and model, reading times, calibrations factors applied and their derivation, etc. Nature of quality control procedures adopted (eg standards, blanks, duplicates, external laboratory checks) and whether acceptable levels of accuracy (ie lack of bias) and precision have been established. 	 Field QC procedures involve the use of certified reference material (CRM's) as assay standards, and ERM include blanks, duplicates. QAQC protocols consist of the insertion of blanks at a rate of one in every 40 samples, insertion of standards (CRM's) at a rate of approximately one in every 20 samples and duplicate field sample analysis of at a rate of approximately one in every 20 samples. A selection of CRM's is available to the geologists and insertion points are predetermined prior to drilling. The geologist has the ability to override this predetermined insertion based on visual and geological characteristics of the current drill hole. Insertion of assay blanks is increased when visual mineralisation is encountered and consists of insertion above and below the mineralised zone. Individual 1m field duplicates RC samples are collected using a riffle splitter. Diamond drill core duplicates were in the form of quarter core, remaining quarter core resides in the core trays on site in Tennant Creek. Laboratory checks include CRM's and in-house controls, blanks, splits, and replicates that are analysed with each batch of samples submitted. These QC results are reported along with sample values in the final analytical report. Barren quartz washes are also routinely used in zones of mineralisation. QAQC data is uploaded with the sample values into ERM's database through an external database administrator (contractor). A QAQC database is created as a separate table in the database and includes all field and internal laboratory QC samples. QC data is reported through a series of control charts for analysis and interpretation by the Exploration Manager or his/her delegate.

Criteria	JORC Code explanation	Commentary
		·
		 The sample sizes are considered to be appropriate to correctly represent the gold mineralisation at the Edna Beryl Exploration Target based on the style of mineralisation (iron oxide copper gold), the thickness and mineral consistency of the intersection(s). Emmerson's sampling methodology (SOP) is available at any time for peer review.
Verification of sampling and assaying	 The verification of significant intersections by either independent or alternative company personnel. The use of twinned holes. Documentation of primary data, data entry procedures, data verification, data storage (physical and electronic) protocols. Discuss any adjustment to assay data. 	 Emmerson's Exploration Manager (Competent Person) has discussed in detail the drill and sample collection procedures with the driller and is satisfied that best practice has been followed. Emmerson's Exploration Manager (Competent Person) has discussed sample preparation and analyses with Genalysis Intertek sample Prep and Lab Manager to confirm the integrity of the sample assay process. Do to the high grade nature of the samples several repeats have been carried out and the repeatability is considered to be reasonable. Screen assays are submitted to assist in correct reporting and particle size analysis. Original data sheets and files are retained to validate the contents of the database against the original logging. No twin drill holes have been completed at the Edna Beryl Exploration Target.
Location of data points	 Accuracy and quality of surveys used to locate drillholes (collar and downhole surveys), trenches, mine workings and other locations used in Mineral Resource estimation. Specification of the grid system used. Quality and adequacy of topographic control. 	 Sample locations are shown in Figure 2 & 3 and Table 1 within the main text. All reported drill hole collars were surveyed (set out and picked up) using a differential GPS and by a suitably qualified company employee. Collar survey accuracy is +/- 30 mm for easting, northing and elevation coordinates. Co-ordinate system GDA_94, Zone 53. Topographic measurements are collected from the final survey drill hole pick up. Downhole survey measurements were collected routinely every 6m down hole using an REFLEX EZ-Shot® electronic single shot camera for RC. A selection of RC holes have been surveyed using a gyroscope tool and accuracy is comparable to the REFLEX single shot too. Diamond drill holes are surveyed every 15m using a REFLEX single shot tool. This survey camera equipment is quoted by the manufacturer to have an accuracy of Azimuth 0-360° ± 0.5° Dip ± 90° ± 0.2° If the measurement is considered to be affected by magnetic material (ironstone) then an average from the last non affected and the next non affected measurement is used. There were no down hole survey issues during this drill program and all collar positions have been validated by the Exploration Manager.
Data spacing and distribution	 Data spacing for reporting of Exploration Results. Whether the data spacing and distribution is sufficient to establish the degree of geological and grade continuity appropriate for the Mineral Resource and Ore Reserve estimation procedure(s) and classifications applied. Whether sample compositing has been applied. 	 Drill holes are spaced 10-15 metres apart in dip and strike. This close spacing is necessary due to the style and morphology of the shear zone being drill tested. The spacing of historic drill hole collars is erratic, possibly to allow for the high degree of drilling deviation encountered in the Tennant Creek Mineral Field. Identified mineralisation within the Edna Beryl Exploration Target has been defined by drill holes on a section spacing of 10 m to 20 m with an average on-section spacing of 10 m. Emmerson considers the Edna Beryl mineralisation to be an Advanced Exploration Target and that it is uncertain that following evaluation and/or further exploration work that the historical estimate will be able to be reported as Mineral Resources or Ore Reserves in accordance with the requirements in Appendix 5A (JORC Code). The air leg holes were space 1m apart.

Criteria	JORC Code explanation	Commentary
Orientation of data in relation to geological structure	 Whether the orientation of sampling achieves unbiased sampling of possible structures and the extent to which this is known, considering the deposit type. If the relationship between the drilling orientation and the orientation of key mineralised structures is considered to have introduced a sampling bias, this should be assessed and reported if material. 	 Exploration drilling is at a high angle to the mineralized bodies and/or shear zone. Exploration drilling is perpendicular to mineralized bodies or shear zone. No orientation based sampling bias has been identified in the data at this point. It is considered that the recent RC and diamond drilling is representative and that no sample bias has been introduced. Results at this stage suggest that the geological targets being tested have been drilled at the correct orientation. The 3 air leg holes were drilled vertically into the floor of the cross cut drive. It is considered that the vertical drilling is representative and that no sample bias has been introduced.
Sample security	The measures taken to ensure sample security.	 RC samples from this round of drilling were selected, bagged and labelled by site geologist and field assistants. They are placed in sealed polyweave bags and then larger bulka bags for transport to the assay laboratory. Diamond core is cut down the core orientation line and same side half core is collected for assay. Core length minimum is 0.8m and maximum 1.5m. Sampling intervals are determined by lithological changes. The assay laboratory confirms that all samples have been received and that no damage has occurred during transport. Tracking is available through the internet and designed by the Laboratory for ERM to track the progress of batches of samples. Sample receipt is logged into ERM's sample ledger. While samples are being prepared in the Lab they are considered to be secure. While samples are being analysed in the Lab they are considered to be secure.
Audits or reviews	The results of any audits or reviews of sampling techniques and data.	No formal audit has been completed on the historical samples. An internal review of the sampling techniques, QAQC protocols and data collection has not been conducted by Emmerson. Digital Rock Services Pty Ltd (1998) and Rocksearch Australia validated historical data on two separate occasions. Minor issues were identified and remedied at the time.

SECTION2 REPORTING OF EXPLORATION RESULTS – EDNA BERYL EXPLORATION TARGET

Criteria	JORC Code explanation	Commentary			
Mineral tenement and land tenure status	 Type, reference name/number, location and ownership including agreements or material issues with third parties such as joint ventures, partnerships, overriding royalties, native title interests, historical sites, wilderness or national park and environmental settings. The security of the tenure held at the time of reporting along with any known impediments to obtaining a licence to operate in the area. 	 The Edna Beryl Exploration Target lies wholly within Mineral Lease C705 (ML C705). The Edna Beryl Exploration Target is located 37kms north of Tennant Creek Township and 3kms east of the Stuart Highway. Edna Beryl is situated on map sheet SE53-14 Tennant Creek 1:250,000 and sheet 5759 Flynn 1:100,000 at GDA coordinate 416500mE 7864700mN. ML C705 is located within Aboriginal Freehold Land held by the Warumungu Aboriginal Land Trust (NT portion 1754). The tenement is 100% held by Emmerson Resources Limited. The exploration target is on Aboriginal Freehold Land. An agreement under the Aboriginal Land Rights (Northern Territory) Act 1976 has been entered into between Emmerson Resources and the Central Land Council on behalf of the Aboriginal landowners. The agreement provides for the protection of sites, the payment of compensation and allows the landowners unfettered access to the lease area (other than the immediate mine site where there are restrictions). Emmerson Resources are in Joint Venture with Evolution Mining. Exclusion Zones are identified within MLC 705 however does not impact on the Edna Beryl Exploration Target area. Approval to drill the third phase of drilling was received from Traditional Owners prior to drilling commencement. MLC 705 is in good standing and no known impediments exist. 			
Exploration done by other parties	Acknowledgment and appraisal of exploration by other parties.	 MILC 705 is in good standing and no known impediments exist. Edna Beryl was discovered in 1935 and mined in the 1940s and 1950s by excavation of vertical shafts and horizontal drives to a maximum depth of about 50 metres. Production up until 1952 was reportedly 2,700 tonnes of ore at an average grade of 53 grams gold per tonne. Giants Reef Mining conducted all known "modern" exploration in and around the Edna Beryl Exploration Target Area. Giants Reef has carried out exploration on the Edna Beryl area from 1990 to 2005 and during this time identified significant gold mineralisation below the original workings. An existing shaft sunk during the earlier mining was refurbished in 1996. In 2004 – 2005 mining was conducted by the Edna Beryl Mining Company (formally known as Craig's Mining Services) in a Tribute arrangement with Giants Reef Mining. Approximately 410 ounces was produced during this period from the upper mineralised pod from an exploration shaft and drive to current depth of 52m. Influx of underground water plus declining gold price ceased the operation in July 2005. 			
Geology	Deposit type, geological setting and style of mineralisation.	 Gold and copper-gold deposits discovered in the Tennant Creek gold field to date, are hosted in the Lower Proterozoic Warramunga Formation; a metamorphosed (greenschist facies) Greywacke-siltstone-shale sedimentary sequence that usually displays a pronounced east-west cleavage. Ore occurs adjacent to steeply dipping, lenticular or pipe-like magnetite/haematite/chlorite/quartz bodies ('ironstone') that are found along east-west trending structures. It is generally thought that the magnetite / haematite was hydrothermally formed in dilation zones along the controlling structures, and that the deposition of gold, sulphides and associated alteration minerals was a later event with mineralisation possibly being derived from a different source but following the same structurally controlled path. In plan view, the ironstone bodies tend to be narrowest in the 			

Criteria	JORC Code explanation	Commentary
		north-south direction and elongated east west, reflecting the
		regional cleavage and shearing. Edna Beryl clearly follows this pattern. Their vertical dimensions may run to hundreds of metres, beyond the reach of surface drilling. Ore grades may occur over substantial vertical intervals of an ironstone pipe or lens, but are not expected to occur over the entire length. The mineralisation style is considered to be Iron Oxide Copper Gold. Supergene enrichment is very evident.
Drillhole	A summary of all information	A list of the drill holes, collar detail and intersections is provided
information	material to the understanding of the exploration results including a tabulation of the following information for all Material drillholes: o easting and northing of the drillhole collar o elevation or RL of the drillhole collar o dip and azimuth of the hole o downhole length and interception depth o hole length.	 in the body of Emmerson Resources latest quarterly report (ASX: January, 2017). A table of significant results is presented in the text, Table 1 and on Figures 2 and 3 within this report.
Data aggregation methods	 In reporting Exploration Results, weighting averaging techniques, maximum and/or minimum grade truncations (eg cutting of high grades) and cut-off grades are usually Material and should be stated. Where aggregate intercepts incorporate short lengths of high grade results and longer lengths of low grade results, the procedure used for such aggregation should be stated and some typical examples of such aggregations should be shown in detail. The assumptions used for any reporting of metal equivalent values should be clearly stated. 	 Mineralized RC and Diamond intersections are reported as down hole intervals and not weighted averages. Mineralisation within Diamond Drill Hole EBWDD054 is reported as a weighted average. The results discussed are exploration results only and no allowance is made for recovery losses that may occur should mining eventually result, nor metallurgical flow sheet considerations.
Relationship between mineralization widths and intercept lengths	 These relationships are particularly important in the reporting of Exploration Results. If the geometry of the mineralisation with respect to the drillhole angle is known, its nature should be reported. If it is not known and only the downhole lengths are reported, there should be a clear statement to this effect (eg 'downhole length, true width not known'). 	The holes drilled within the Edna Beryl Exploration Target area are perpendicular the east-west striking mineralised zone. The holes were designed and drilled perpendicular to the steep dipping mineralised zone making the intercepts approximate to true width.
Diagrams	Appropriate maps and sections (with scales) and tabulations of intercepts should be included for any significant discovery being	Refer to Figures in body of text.

Criteria	JORC Code explanation	Commentary
	reported. These should include, but not be limited to a plan view of drillhole collar locations and appropriate sectional views.	
Balanced reporting	Where comprehensive reporting of all Exploration Results is not practicable, representative reporting of both low and high grades and/or widths should be practiced to avoid misleading reporting of Exploration Results.	 Due to the age the Resource Estimation for the Edna Beryl resource, Emmerson are cautious and do not believe the historical Resource Estimate can be reported in accordance with the current 2012 JORC Code. Emmerson considers the Edna Beryl mineralisation to be an Advanced Exploration Target. It is uncertain that following evaluation and/or further exploration work that the historical estimate will be able to be reported as Mineral Resources or Ore Reserves in accordance with the requirements in Appendix 5A (JORC Code).
Other substantive exploration data	Other exploration data, if meaningful and material, should be reported including (but not limited to): geological observations; geophysical survey results; geochemical survey results; bulk samples – size and method of treatment; metallurgical test results; bulk density, groundwater, geotechnical and rock characteristics; potential deleterious or contaminating substances.	 Geotechnical logging was carried out on all historical and current diamond drill holes for recovery, RQD and number of defects (per interval). Information on structure type, dip, dip direction, alpha angle, beta angle, texture, shape, roughness and fill material was stored in the structure table of the Micromine database. Density measurements were routinely collected by Giants Reef and Emmerson geologists. Metallurgical testing of selected mineralised Edna Beryl samples was conducted by Metcon Laboratories Pty Ltd in 1996. Metallurgical testing concluded that 70% of the ore could be gravity recovered with the remaining gold cyanide soluble so that total gold extraction of >98% could be obtained. Screen Fire Assay of selected samples was conducted by Giants Reef Mining. Geophysical magnetic susceptibility logging is completed at 1m intervals on site (RC drilling) and in the core shed for selected sections of diamond core. Thin section and polished samples were collected by Giants Reef Mining to assist in the refinement of the geological model.
Further work	 The nature and scale of planned further work (eg tests for lateral extensions or depth extensions or large-scale step-out drilling). Diagrams clearly highlighting the areas of possible extensions, including the main geological interpretations and future drilling areas, provided this information is not commercially sensitive. 	 RC and diamond drilling (Phase 3) is completed. This information will further assist in confirming the geological and grade continuity of gold mineralisation already intersected. Gyro survey of completed holes. Optical / Acoustic televiewer survey of selected drill holes. Down hole density and 3 component magnetometry underway. Current drill hole spacing is still considered too wide to enable an accurate Mineral Resource Estimate. Higher gold grade intersections selected for screen fire assay. Twin hole drill program to be designed. Petrological study of selected core and drill chips is underway. Geological interpretation as discussed in the text.