

#### ASX ANNOUNCEMENT / MEDIA RELEASE

ASX:ABU

20th January, 2012

# ABM Resources NL and Tanami Gold NL enter Memorandum of Understanding to collaborate in an investigation of processing high grade gold mineralisation from ABM Resources' Old Pirate Prospect at Tanami Gold's Coyote Gold Mine

ABM Resources NL ("ABM Resources" or the "Company") is pleased to announce that it has entered into a Memorandum of Understanding ("MoU") with Tanami Gold NL ("Tanami Gold") to collaborate in assessing the economic potential of processing high grade gold mineralisation from ABM's 100% owned Old Pirate High Grade Gold Prospect at Tanami Gold's Coyote Gold Mine (also known as the "Western Tanami Operations"). The Old Pirate Prospect is located 45 kilometres from the Coyote Gold Mine.

The Old Pirate Gold Prospect contains a series of high grade gold-bearing quartz veins which outcrop at surface and have been intersected by drilling to about 200 metres depth. A recent surface bulk longitudinal trenching program resulted in exposing gold bearing veins between 0.3 metres and 6 metres wide, and resulted in 582 metres combined strike length averaging 23.98g/t gold (see Figure 2 and Figure 3). Further trench results are expected shortly.

Darren Holden, Managing Director of ABM Resources said, "The Old Pirate Gold Prospect is possibly one of Australia's few remaining systems with high grade visible gold in veins at surface and no historic workings. The location of Old Pirate, only 45 kilometres from the Coyote Gold Mine, logically suggests the possibility for mining high grade material without the need for the construction of a separate processing facility. The MoU signed with Tanami Gold heralds the start of a collaborative investigation which may lead to fast-tracking ABM into a producing gold company. The MoU is non-exclusive and ABM retains the full optionality of potentially advancing Old Pirate as a stand-alone mining operation or as part of a future development plan for the Twin Bonanza Gold Camp which includes the Buccaneer Porphyry Gold Deposit and several new extensional discoveries."

## The Memorandum of Understanding

The Memorandum of Understanding (MoU) is a commitment by both Companies to work collaboratively over the next 6 months in assessing the economic potential of processing material from the Old Pirate Gold Prospect at the Coyote Gold Mine. If the preliminary investigations and future studies, including feasibility studies, are successful, the parties have agreed to negotiate in good faith for a definitive agreement which will be for the mutual economic benefit of both parties.

Old Pirate is located on an Exploration License, and a Mineral Lease will need to be granted before mining can commence. ABM is yet to establish a mineral resource or reserve at Old Pirate as a basis for studies relating to economic extraction. Initial resource estimation work is intended to be carried out within the coming months. Further detailed drilling based on the spatial and statistical distribution of gold as indicated by the Company's recent successful longitudinal trench sampling program is also intended to be carried out in 2012.

## About the Old Pirate High Grade Gold Prospect

The Old Pirate High Grade Gold Prospect is located in the Northern Territory approximately 16 kilometres east of the Northern Territory / Western Australia border and 45 kilometres from Tanami Gold's Coyote Gold Mine (Figure 1).

Gold at Old Pirate is hosted in a series of quartz veins between 0.3 metres and 6 metres in width which outcrop at surface and have been confirmed to at least 200 metres below surface in a 600 metre by 250 metre zone.

During 2010 and 2011 ABM reported several drill results from Old Pirate including high grade results of **9 metres** averaging 100.9g/t gold (refer release dated 07/09/2011) and **5 metres averaging 274g/t gold** (refer release dated 27/07/2010). Furthermore ABM Resources has also reported results of the first three phases of its bulk longitudinal trenching program which has revealed combined quartz vein strike lengths at surface totalling **582** metres averaging 23.98g/t gold (refer release dated 5/01/2012) and an average vein width of 1.2 metres.

ABM intends to complete the first resource estimation work on this prospect in the coming months. In addition, the longitudinal trenching work has indicated several extensions that have yet to be tested with drilling and also indicates the optimal drill spacing required for further extensional resource definition work to be carried out in 2012.

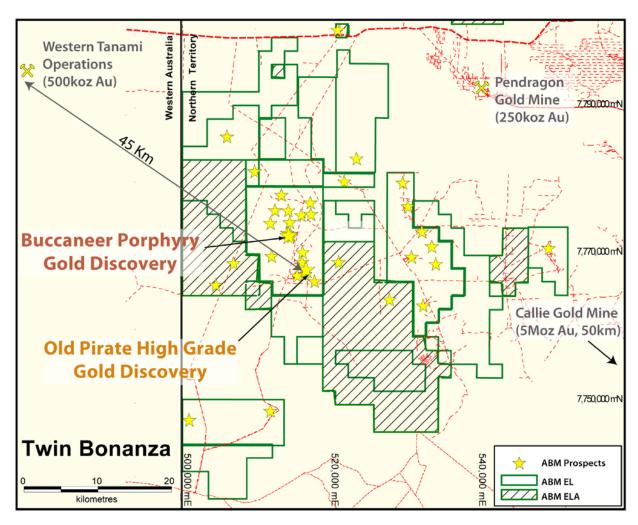


Figure 1. Location map of the Old Pirate Prospect relative to the Coyote Gold Mine (Western Tanami Operations).

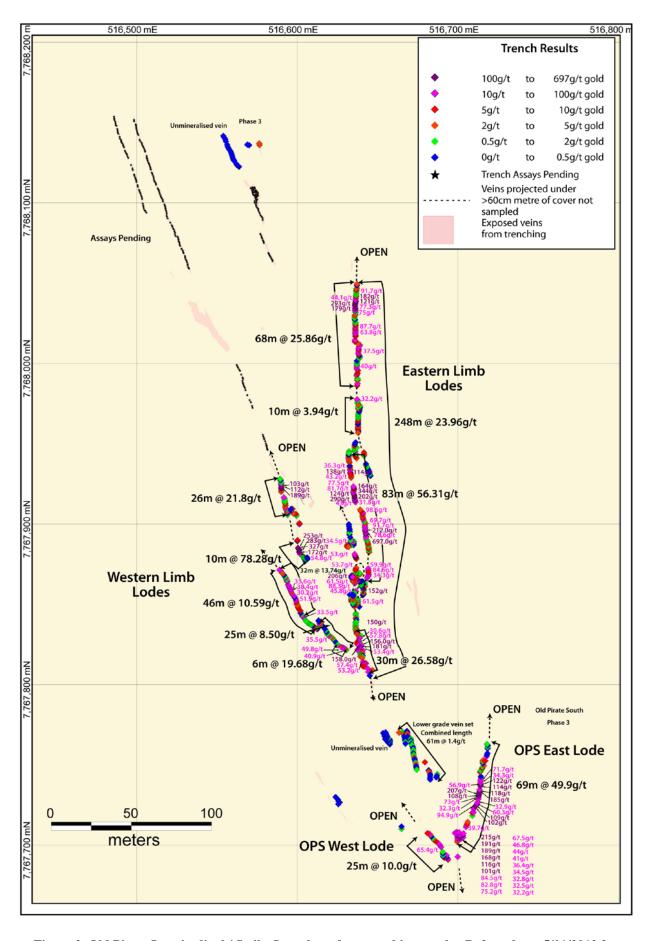


Figure 2. Old Pirate Longitudinal / Strike Length surface trenching results. Refer release 5/01/2012 for details.

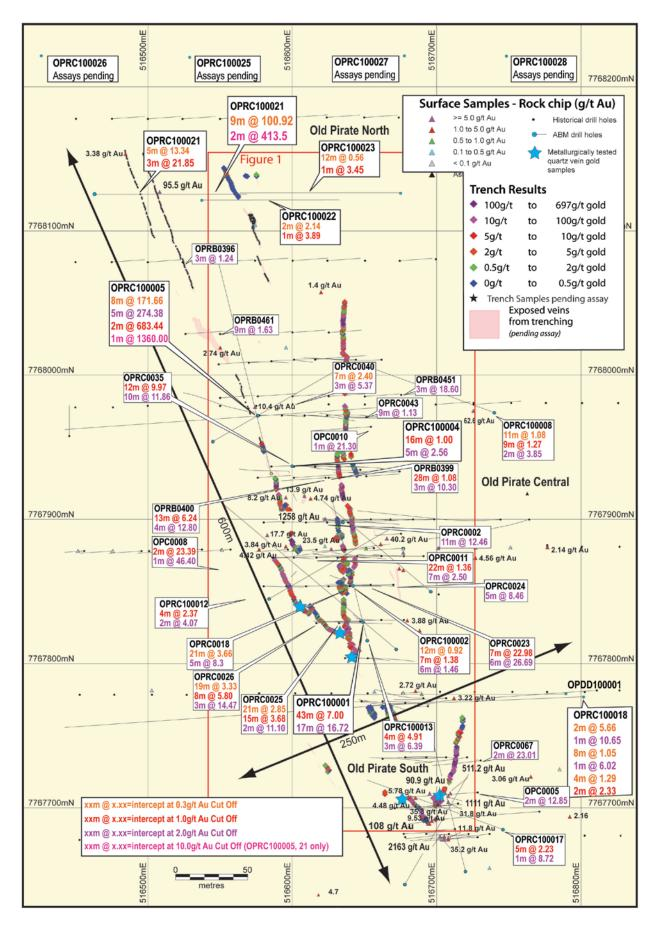


Figure 3. Old Pirate surface sampling and selected drill results.

Signed

Darren Holden Managing Director ABM Resources NL.

## **Competent Persons Statement**

The information in this report that relates to Exploration Results, Mineral Resources or Ore Reserves is based on information compiled by Mr Darren Holden who is a Member of The Australasian Institute of Mining and Metallurgy. Mr Holden is a full time employee of ABM Resources NL and has sufficient experience which is relevant to the style of mineralisation and type of deposit under consideration and to the activity which he is undertaking to qualify as a Competent Person as defined in the 2004 Edition of the "Australasian Code for Reporting Exploration Results, Mineral Resources and Ore Reserves". Mr Holden consents to the inclusion in the documents of the matters based on this information in the form and context in which it appears.

For Further Information Please Contact

Jutta Zimmermann CFO / Company Secretary Darren Holden Managing Director Berdine Mastaglia
Investor Relations Manager